

April Board Meeting

- www.srtc.org
- 509-343-6370
- 421 W Riverside Ave Suite 500Spokane WA 99201




Test driving an EV Truck at Kenworth Sales & Service

GSI - State of the Region 2025



SRTC Rebrand Launch





Ben Kloskey at APA Conference 2025



Horizon 2050 Workshop at Airway Heights Rec Center



SRTC at El Mercadito

Last Horizon 2050 Workshop on April 17



Spokane Bike Swap & Expo on April






Scan for the Survey!



Spokane Regional Health District: Walk Audit Pilot Program Overview

Samantha Hennessy Health Program Specialist 2 <u>shennessy@srhd.org</u>







Program Overview

Walk Audit Summary Overview

Partnership Opportunity



HEALTH



Program Overview





The Bigger Picture



Walk Audit Summary Becomes Public

Summary Used On Grant Application



Completed Walk Audits

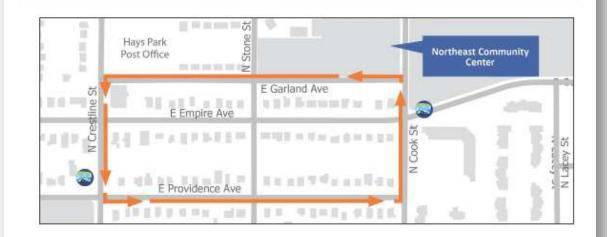
Walk Audit #	Date Completed	Auditors	Neighborhood or Jurisdiction
1	7/16/24	Public	Bemiss
2	8/6/24	Public	Riverside
3	12/12/24	Staff	Spokane Valley
4	12/12/24	Staff	Hillyard
5	12/12/24	Staff	Minnehaha



Walk Audit Summary Overview



Walk Audit Route #1 Summary



Conducting Walk Audits

A walk audit is a simple exercise that identifies and records sidewalk conditions, barriers and assets to walking, and the perceptions of people walking. It is used to improve walking conditions on a pre-planned route. Additionally, walk audits can help to understand the environment from an all-ability inclusive perspective. Walk audits can be used to build awareness of the importance of walkable design, identify specific pedestrian safety issues, advance policy and community development goals, inform planning decisions, and improve health and quality of life for residents.

To suggest a walk audit route in the Spokane region, please email Samantha Hennessy at shennessy@srhd.org.

Walk Audit Details

Date and time: July 16, 2024, 8-9 a.m.

Route: Northeast Community Center Bemiss Neighborhood Loop

Hosts: staff from Spokane Regional Health District Weather: sunny, temperatures ranging from 73-80 F

Nearby Destinations

Nearby destinations include Hays Park, Shaw Middle School, and Spokane Public Library – Hillyard.

Walk Audit Summary Overview Cont.




Observations

- The sidewalk on North Cook Street near the Heritage Heights Apartments was in great condition and had a barrier between pedestrians and drivers. Much of the route did not have a separation or buffer.
- At the North Cook Street and East Empire Avenue intersection, there are button-activated flashing signs.
- Most of the route had curb cut ramps where the sidewalk was interrupted by a street. The direction of the curb-cut
 ramps is frequently unsafe along North Crestline Street as it directs pedestrians into traffic or the bicycle lane.
- Much of the route has poor sidewalk conditions, including raised sections from tree roots and cracks. This makes
 sidewalks difficult for pedestrians to navigate.
- Many obstacles blocked the route, including utility poles, overgrown landscaping, and a Lime Scooter. Like sidewalk conditions, obstacles make sidewalks difficult to navigate.
- Bike lanes, when present, were filled with debris which creates an unsafe riding space.
- There was one Spokane Transit Authority bus stop on North Crestline Street between East Empire Avenue and Providence Avenue close to the alley.
 - The transit stop does not protect waiting passengers.
 - The auditors would not feel safe waiting in this location.









- 1. North Cook Street near the Hentage Heights Apartments with barrier for pedestrians
- 2. Crosswalk on East Empire Avenue with button activated flashing light and small post
- 3. Curb cutout on North Crestline Street heading into the bike lane and traffic
- 4. Sidewalk section on East Providence Avenue with crumbling material
- 5. Raised sidewalk sections of up to 2 inches on East Providence Avenue due to tree root
- 6. Landscaping obstacle on North Crestline that was 20 feet long down the sidewalk
- 7. Debris in bike lane (garbage and rocks up to 2 inches in diameter)
- . Close up of bike lane debris
- Bus stop on North Crestline

9.

"The pictures provided in this section were taken after the walk audit.

Walk Audit Summary Overview Cont.

Recommendations

The following recommendations are suggestions to improve pedestrian access in the Bemiss neighborhood.

Recommendations were identified through auditor forms and notes, auditor discussion, and the AARP Build a Better Neighborhood tool.

Top Auditor Recommendations

- Repair sidewalks
- Improve landscape maintenance

Other Recommendations

- Add pedestrian-friendly lighting to pedestrian walkways
- Add safety barriers between the sidewalk and street
- Add outdoor seating for public use at the bus stop
- Create a four-way stop at the East Empire Avenue and North Cook Street intersection

Walk Audit Participants

Special thanks to the volunteer auditors: Charles Hansen Dennis Swennumson Jennifer Simons Justin Hansen Laura Johnson Michael Cathcart Savanna Carr







Are there any efforts that we should be aware of where we can collaborate?

How can we partner in this work?

Partnership Opportunity

HEALT





Samantha Hennessy

shennessy@srhd.org

Thank you





HORIZONSpokane Metropolitan2050Transportation Plan

Needs Assessment – Regional Project Matrix


Board of Directors Agenda Item 5 | Pg. 15 Jason Lien April 10, 2025



Spokane Regional Transportation Council

Metropolitan Transportation Plan Update

Blueprint of projects, programs, strategies for the regional transportation system. All modes.









Needs Assessment for Horizon 2050

- Objective:
 - Develop a master list of projects and programs that are regional in scope
 - Assess through the lens of SRTC's Guiding Principles
- Inform project list and program areas in Horizon 2050, maintenance/preservation needs, overall costs & timelines



Needs Assessment

- Draft Project Matrix complete
- Sourced from:
 - Agency studies and plans
 - Local Capital and/or Transportation Improvement Programs
 - Unified List
 - Horizon 2045
 - Focused interviews with Agencies and Tribes



Board Input

Questions on the Matrix?



Horizon 2050 | 21

Next Steps

- Final refinements to Project Matrix
- Filter projects:
 - Consistency with Guiding Principles / plans



Horizon 2050 Categories of Need

- Operations & Maintenance
- Preservation
- Regionally Significant Projects
- Programmatic Buckets



Horizon 2050 Categories of Need

- Operations & Maintenance
- Preservation
- Regionally Significant Projects
- Programmatic Buckets



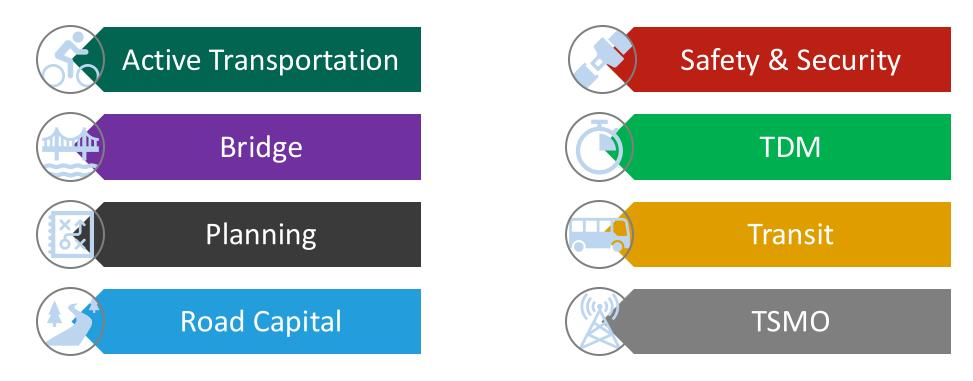
Regionally Significant

- Named projects for integration in Horizon 2050 & travel demand model
 - Regional facility
 - Change in capacity
 - Impacts freeway or freeway interchange
 - Fixed transit service
- Expect funds to be available



Programmatic Buckets

Other essential projects organized in programs





Project Decisions

- Financial forecast estimated costs & revenues
 - Working toward a financially constrained plan
- Project Matrix is large not all projects will move forward
- Committees & Board discussions over next 2 months



Timeline

	Jan	Feb	Mar	April	May	June	July	Aug	Sept	Oct	Nov	Dec
Public Outreach												
Project Matrix												
Draft H2050									$\overrightarrow{\mathbf{x}}$			
Adopt H2050												



Public Outreach

- Equity Working Group Jan. 31
- Lunar New Year Celebration Feb. 1
- EWU / Cheney Feb. 24
- Catalyst Building Feb. 25
- Liberty Park Library March 4
- Airway Heights Community Center March 6

- El Mercadito March 29
- Spokane Valley Library April 1
- Spokane Central Library April 17
- Bike Swap April 19
- Liberty Lake Farmers Market May 17



Comments / Questions

Jason Lien, SRTC jlien@srtc.org 509.343.6370 Sean Messner, CivTech smessner@civtech.com 509.236.0800

HORIZON 2050 Spokane Metropolitan Transportation Plan

Thank You



SFY 2026-2027 UPWP - Draft

SRTC Board of Directors Meeting Agenda Item 6 Page 16

April 10, 2025



Spokane Regional Transportation Council

Unified Planning Work Program (UPWP)

Unified Planning Work Program

State Fiscal Years 2026-2027 07.01.2025 - 06.30.2027



Task 1: Program Administration and Coordination

Task Overview

Program Administration is a core MPO and RTPO function. The purpose of this task is to administer the overall metropolitan transportation planning process in an open and collaborative environment. Program administration activities are undertaken to ensure MPO compliance with applicable provisions of Titles 25, 40, and 49 of the US Code and the Code of Federal Regulations that call for a continuing, comprehensive, and cooperative metropolitan transportation planning process. Program administration activities also ensure RTPO compliance with RCW 4780 and Chapter 468-86 WAC. Among other activities, this task includes contract development and oversight, the development, tracking and reporting of the Unified Planning Work Program and the professional development and management of personnel.

Task 1 Major Milestones and Products

- Complete annual onsite review and UPWP progress update with WSDOT Tribal and Regional Integrated Planning, FHWA and FTA. (April 2026 and 2027)
- Develop an annual budget and associated work plan, and successfully complete annual audits. (October 2025 and 2026)
- Engage in Strategic Planning and team development activities. (June 2026)
- Review the 2026-2027 UPWP for potential modifications and develop the Annual UPWP Performance and Expenditure Report as required by federal regulations. (September 2025 and 2026)
- Prepare the SFY 2028-2029 UPWP. Review and update the associated funding
 agreement as necessary. (June 2027)
- Conduct outreach with state and federal legislators regarding the Unified List of Regional Transportation Priorities. (state: September 2025 and 2026; federal: April 2025 and 2026)

Sub-Task 1.1: Program Management and Support

This subtask includes the activities necessary to effectively manage the metropolitan transportation planning process as required by federal and state regulations.

SPOKANE REGIONAL TRANSPORTATION COUNCIL | 23

Task 1 Responsibilities

SRTC staff serves as lead in coordination with members, STA and WSDOT.

Table 1: Summary of Task 1 Revenues and Expenditures Expanditure Davanuas COST (ENUMA /ETA) 611,162 Salaries & Benefit 578,723 FHWA - STRC. Metro Banaino 168 COD Ouerheart 222,758 5 RTPO 30.000 Direct Costs \$ 70,000 \$ 92,303 Consultants \$ 30,000 Local TOTAL \$ 901.465 TOTAL \$ 901.465 Budget Compo FTE Statting Compar 901,465 SFY 2028-2027 SFY 2020-2021 1.51 SEY 2024-2025 \$ 852,223 SFV 3024-2025 2.58 SFY 2022-2023 \$ 842,540 SFY 2022-2023 1.85 SPOKANE REGIONAL TRANSPORTATION COUNCIL | 27 **Task Budget**



Table A-4: Expenditure Forecast by Sub-Tasl

Task	Personnel E Indirect Expenses	Education Training, 6. Travel	Equipment 6 Software	Consultants & Data Collection	TOTAL
1. Program Administration & Coordination					901,46
Administration Sub-Tasks 11-14 & 1.6	693,479			50,000	725,47
Training 15	107,985	70,000			177,98
2. Public/Stakeholder Participation & Education	-				582,98
Public Coordination & Outreach 2.1	271,215		2,500		273,71
Stakeholder Coordination 2.2	190,501	10,000			360,50
Title VE 2.3	46,955				46,95
Website and Social Media 2.4	98,820			8,000	301,82
3. Data Management & Systems Analysis					736,29
Data & Software Management \$1	151,535		9,000	5,000	100,55
GTS & Spatial Analysis 3.2	241,154	5,050	44,000		288,15
Data Visualization & Cartography 3.3	67,735		3,000		70,75
Socioeconomic Data Collection & Forecasting 3.4	91,374	0			91,57
Systems Analysis & Data Application 3.5	111,044		006.6		125,49
4. Metropolitus Transportation Plan (MTP)	- V				605,75
Long Range Transportation Planning 4.1	474,555				474,15
Agency Support & Coordination 4.2	65,004				65,00
Active & Public Transportation 4.3	67,192				67,19
5. Transportation Improvement Program (TIP)	/				445,89
TIP Development & Holintenance 5.1	206,177		34,500	100,000	590,67
Coordination and Project Tracking 5.2	145,218				145,2
6. Congestion Hanagement Process (CMP)					225,15
CMP Activities 6.1	18,390			150,000	168,51
Spokone Reg. Trans. Mgr. Center Support 6.2	54,764				\$4,76
7. Planning Consultation & Studies					2,418,63
General Planning Support & Coordination 7.1	212,871			1,200,000	1,412,87
Regional Transportation Priorities 7.2	98,128				96,11
Safety Education Campoign 7.3	53,535			415,000	468,53
Interstate-90 Study 74	36,071			250,000	286,07
Transportation Funding Study 75	35,075			136,000	153,02
8. RTPO Planning Functions					206,07
General RTPD Activities 81	75,697				75,69
Countywide planning policies certification process 8.2	130,376				130,37
	3.702.444	\$3.000	101,800	2,274,000	0,161,34



SFY 2026-2027 Unified Planning Work Program

Category	Key Activities
Program Administration	 Annual Budget Development/ Audit Strategic Planning / Staff Development SFY 2028-2029 UPWP Development Board & Committee Meetings/Support
Public Participation/Outreach	 Update the Public Participation Plan Support MTP Outreach Initiate regular communication Initiate Lunch & Learns Host Annual Summit
Data Management	 Support TPM Target Setting (PM-1,2 & 3) Update the High-Injury Network (safety data) Data program process development Update travel demand model



SFY 2026-2027 Unified Planning Work Program

Category	Key Activities
Metropolitan & Long-Range Planning	 Complete Horizon 2050 (long-range plan) Human Services Transportation Plan Update Integrate Resiliency Metrics into project scoring Conduct a truck parking assessment & study Update the Safe & Complete Streets Policy Coordinate with WSDOT & STA planning activities
Transportation Improvement Program	 Annually Develop 4-year TIP & Guidebook Complete annual reports (TAP, CMAQ, obligation) Develop Economic Assessments of Projects
Congestion Management Program	 Support the SRTMC Develop a CMP performance measure report Update the Regional ITS Architecture

SFY 2026-2027 Unified Planning Work Program

Category	Key Activities
Planning Coordination & Studies	 Complete a funding alternatives study Implement a safety education campaign Develop a scope of services for I-90 supportive planning Update the Unified List of Regional Priorities
Regional Transportation Planning Organization	 Complete a Regional Transportation Plan Support comprehensive plan updates & certification review Facilitate the Regional Alternative Transportation Fuels Coalition



Next Steps

- Public Review Period is set to begin.
- April/May Present Draft SFY 2026-2027 UPWP
- May/June Adopt SFY 2026-2027 UPWP

